Draft Leicester Local Plan (2020 – 2036) Public Consultation

Joint Adult Social Care & Health Scrutiny


h October 2020

Local Plan – Adult Social Care and Health

- Cross Cutting in the local Plan Includes:
- Housing Sheltered Housing/Affordable/Accessible
- Good Design High Quality Design/Inclusive design
- Transport Active Travel/Public Transport
- Climate Change Air Quality
- Employment Jobs and Training
- Open Space Access for All/Physical benefits
- Health and Well being Chapter in Local Plan



White Paper: Planning for the Future



- Growth, renewal, protection designations
- National development management policies
- Permission in principle, permitted development and local design codes
- Housing Methodology
- Timescales



The Importance of a Local Plan

Draft Local Plan for public consultation has been produced

- Originally planned for March but delayed due to Covid to allow effective public consultation
- Statement of Community Involvement (SCI) revised
- Consultation on same draft plan and supporting evidence proposed in March
- Additional evidence has been completed and will be consulted on at the same time but will not inform this current draft plan



The Importance of a Local Plan

Plan will cover the period 2020 – 2036 and seeks to:

- Meet the needs for homes, jobs, shopping, and leisure
- Allocate sites for the above
- Set the council's planning policies (e.g. Climate Change and Public Health)
- Encourage Investment & Economic Growth
- Facilitate Place-making and set high quality design expectations
- It also includes specific policies to consider planning application
- The plan needs to be evidenced as viable and deliverable

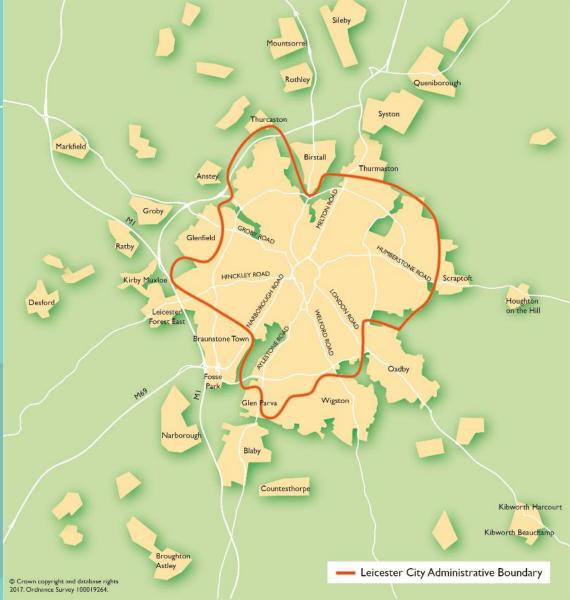


A Growing City



A Growing City

- Leicester has already grown through the boundary and will continue to do so
- Strategic Growth Plan approved to shape the future of Leicester and Leicestershire to 2050
- Recognises approx 1/3 City growth may need to be redistributed to Districts



Housing Strategy

- Housing Need -1,712 a year until 2036
- 29,104 dwellings over plan period
- Any unmet need will need to be redistributed to adjacent districts and agreed through a Statement of Common Ground

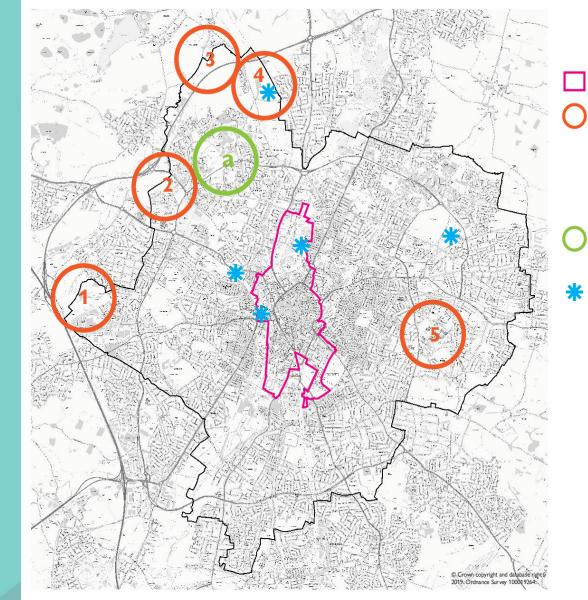




Housing Strategy – Draft Allocations

- 5 Strategic Sites
 - Former Western Park Golf Course (LCC ownership Housing/Open Space/Employment)
 - East of Ashton Green (LCC ownership Includes Open Space/Employment)
 - North of A46 bypass (LCC/Private ownership Including Open Space)
 - Land at Billesdon Close and Paddock (Private ownership)
 - Leicester General Hospital (NHS)
- Approximately 85 other sites for housing (Mix of LCC and Privately owned sites)
- Central Development Area (CDA) City Centre and Brownfield Sites
- Other Allocations Education, Gypsy and Travellers and Red Hill Roundabout



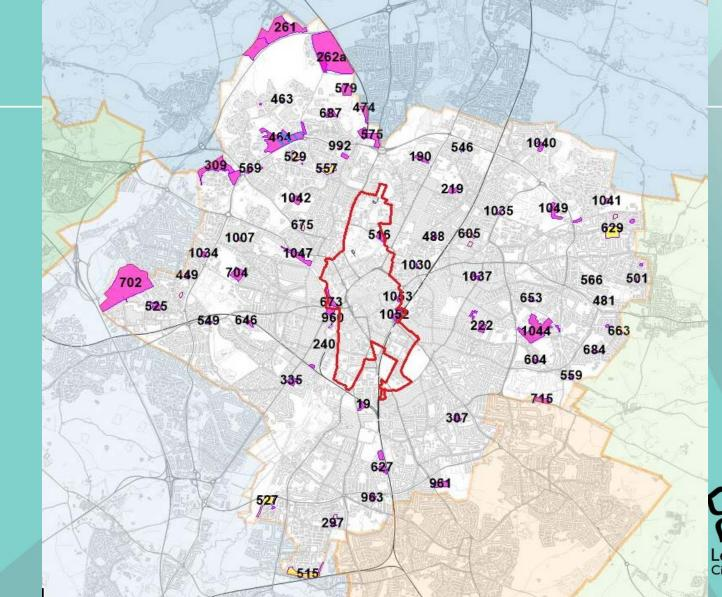


Central development area

Strategic housing site 1. Western Golf Course 2. Land West of Anstey Lane 3. Land North of A46 Western Bypass 4. Land East of Leicester Road 5. Land at Leicester General Hospital

Strategic employment site a. Land at Beaumont Park

Proposed new school allocation





Housing Strategy

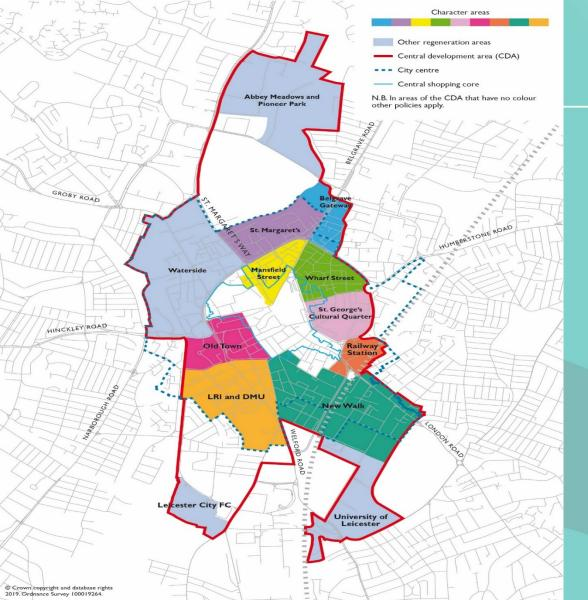
- Housing need 29,104 dwellings
- Anticipated Supply identified in the Plan 21,362 dwellings
- Shortfall 7,742 to be redistributed through agreement with the district councils



Local Housing Needs Study 2020

- Does not inform the current plan; key evidence for next stage of the plan
- Overall need: 29,478 homes (1,734 dpa)
- Of which 12,206 affordable housing need
- 6,098 homes for older people (specialist housing). This includes:
 - Sheltered housing may include communal facilities including lounge, laundry, guest suite
 - Extra care housing have additional facilities including restaurant, hobby rooms with domestic support and personal care, on-site staff.
- **10,821 additional** adapted homes (accessible, adaptable & wheelchair user dwelling) 37% of LHN.
- 4,800 bedspaces student need over Plan period
- 30 plots of self-build/custom build per annum need





Central Development Area (CDA)

- Providing around 4900 dwellings
- Also focus for commerce, retailing, culture, leisure and entertainment
- Character Areas defined
- Protect and enhance Historic Environment



Health and Wellbeing

Local areas in which people live, work and play can support improvements in physical and mental and well being issues by affecting the degree to which people are able to access healthy life styles and enjoy happy and satisfying lives.

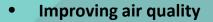
- Worked closely with Public Health colleagues so that the New Local Plan will support positive health and wellbeing out comes for people living in the City.
- New "Health and Wellbeing" chapter:
- Importance & commitment to reducing health inequalities
- Broad overarching policy to set the scene and bring it all together
- New policy: Health Impact Assessments major new development





Health and Wellbeing - Cross Cuts Across Plan

- Housing right mix and type, affordable, Internal residential space standards. (decent homes for everyone)
- **Delivering quality places** Safe & Inclusive design, promoting active travel, changing places facilities.
- Employment Employment Support Strategy policy – Employment and skills Plans to enable local people to secure employment and training opportunities
- Spaces for growing food allotments, green roofs
- Open space, sport and recreation & natural environment – access to good quality open spaces – (physical health & mental wellbeing.







Key Strategy - Employment

- Employment Need 67 Ha for light/general industry and small scale storage
- Sites provide 44ha of employment land
- 45,000 sqm offices
- Large scale warehousing/storage provided mainly in districts



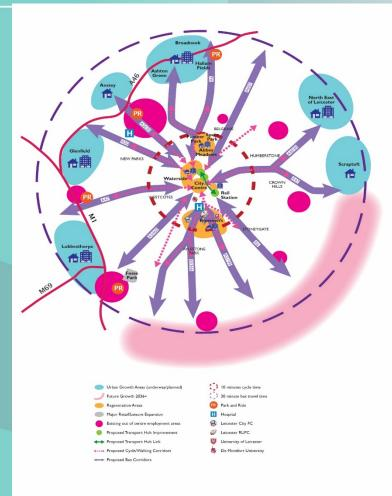
Key Strategy – Open Space

- Balance between Housing, Employment and Public Open Space
- Combination of population growth and planned development will mean that some green wedge will be lost and quantity of public open space will be reduced
- However, opportunities to secure new public open space on Strategic Sites and improve existing public open space



Key Strategy – Transport

- Links to new Local Transport Plan (Consultation to commence early 2021), Transforming Cities Programme and Work Place Parking Levy
- Improving main transport hubs and the connections between them
- Fast, efficient, and enhanced bus network
- Promoting walking, cycling and sustainable transport
- Improving Leicester's Air Quality
- Supporting future transport Improvements including road and rail



Key Policies in Draft Local Plan

- Climate Change policies will contribute in an integrated way including Air Quality, SuDs, flooding, transport, energy.
- Health and Wellbeing Crossover with other policies. e.g. Good Design, Open Spaces, Employment, Transport
- Affordable Housing: Up to 30% on greenfield sites
- Internal Space Standards City wide
- Houses in multiple Occupation/Student Housing /Retention of Family Homes



Key Policies in Draft Local Plan

- Delivering Quality Places Tall Buildings, Inclusive design, backland development
- Heritage Preservation of Archaeology and City's Heritage Assets
- Culture and Tourism includes Great Central Railway Museum and Places of Worship



Key Policies in Local Plan

- St Georges Quarter Policy to build on success of arts, cultural industries in this particular area
- Neighbourhood Employment Areas Protect smaller areas of employment land which are usually within residential areas
- Retailing Policies to support City Centre, District and Local Centres. Support for Leisure and Cultural facilities



Key Policies in Local Plan

- Open Space Maintain and enhance the quality of open space network (including s106)
- Biodiversity Gain Protection of existing designated sites and support for net gain – subject to Government guidance
- Protection of existing sports pitches and support for new facilities



Timetable

- Issues and Options Public Consultation complete
- Emerging Options, Sites and Development Management Policies – Public Consultation completed
- Full Council 19th February 2020 approved
- Public Consultation (Reg 18) to commence 14th September 2020 for 12 weeks
- Submission Local Plan Consultation (Reg 19) Autumn 2021
- Adoption Summer/Autumn 2022





Themes for Discussion

Government's new Planning Agenda

- Recent changes to use class order and permitted development rights
- Planning for the Future White paper
- Possible new Housing target formula and implications for working with the districts
- Environment and Climate
 - Climate Emergency
 - Environment and Open space
 - Energy
 - Transport
 - Green jobs

Proposed Site allocations

- Strategic sites General Hospital, schools,
- Non-Strategic sites/ward issues
- Retail, Leisure and Employment
 - Future of city centre
 - Offices
 - Implications of the Government's new Class E: combining retail leisure and business use classes
- Housing
 - Space standards
 - Accessibility
 - Affordability and delivery of council houses
 - Local issues: HMOs, Article 4 Directions
- COVID and Arrangements for consultation
 - Long term vs short term implications?
 - Making arrangements for inclusive engagement
- Any Other Issues?

